

Image 197: View of Field Conditions during Pedestrian Survey at GSH3068 (Photo Taken July 30, 2013; Facing East)



Image 198: View of Crewmembers Pedestrian Surveying at 5 m Intervals at GSH3068 (Photo Taken July 30, 2013; Facing East)



Image 199: View of Crewmember Test Pitting at a Maximum Interval of 5 m at GSH3068 (Photo Taken August 20, 2013; Facing South)



Image 200: View of Typical Test Pit Excavated 5cm into Subsoil at GSH3068 (Photo Taken August 20, 2013)



Image 201: View of Crewmember Test Pitting to Confirm Disturbance at Grand Bend Line from GSH1528 to GSH1016 (North) (Photo Taken September 3, 2013; Facing South)



Image 202: Area of No Archaeological Potential – Disturbed Lands at Grand Bend Line from GSH1528 to GSH1016 (North) (Photo Taken September 3, 2013; Facing South)



Image 203: View of Disturbed Test Pit at Grand Bend Line from GSH1528 to GSH1016 (North) (Photo Taken August 29, 2013)



Image 204: Area of No Archaeological Potential – Disturbed Lands at Grand Bend Line from GSH1528 to GSH1016 (North) (Photo Taken August 29, 2013; Facing Northwest)



Image 205: View of Crewmember Test Pitting to Confirm Disturbance at Babylon Line from GSH2058 to GSH2030 (Photo Taken August 29, 2013; Facing Northwest)



Image 206: View of Disturbed Test Pit Excavated at Babylon Line from GSH2058 to GSH2030 (Photo Taken August 29, 2013)



Image 207: Area of No Archaeological Potential – Disturbed Lands at Babylon Line from GSH2058 to GSH2030 (Photo Taken August 29, 2013; Facing North)



Image 208: View of Crewmember Test Pitting to Confirm Disturbance at Babylon Line from GSH2058 to GSH2030 (Photo Taken August 29, 2013; Facing South)



Image 209: View of Disturbed Test Pit Excavated at Babylon Line from GSH2058 to GSH2030 (Photo Taken August 29, 2013)



Image 210: Area of No Archaeological Potential – Disturbed Lands at Babylon Line from GSH2058–GSH2030 (Photo Taken August 29, 2013; Facing North)



Image 211: View of Crewmember Test Pitting to Confirm Disturbance at Blackbush Line from GSH1758 to GSH2252 (Photo Taken August 28, 2013; Facing South)



Image 212: View of Disturbed Test Pit Excavated at Blackbush Line from GSH1758 to GSH2252 (Photo Taken August 28, 2013)



Image 213: Area of No Archaeological Potential – Disturbed Lands at Blackbush Line from GSH1758 to GSH2252 (Photo Taken August 28, 2013; Facing South)



Image 214: View of Crewmember Test Pitting to Confirm Disturbance at Mollard Line from GSH1559 to GSH1099 (Photo Taken August 26, 2013; Facing East)



Image 215: View of Disturbed Test Pit Excavated at Mollard Line from GSH1559 to GSH1099 (Photo Taken August 26, 2013)



Image 216: Area of No Archaeological Potential – Disturbed Lands at Mollard Line from GSH1559 to GSH1099 (Photo Taken August 26, 2013; Facing North)



Image 217: Area of No Archaeological Potential – Disturbed Lands at Bronson Line at GSH1077 (Photo Taken August 29, 2013; Facing South)



Image 218: View of Crewmember Test Pitting at a Maximum Interval of 5 m at Huron Street at GSH1013 (Photo Taken August 9, 2013; Facing South)



Image 219: View of Disturbed Test Pit Excavated at Huron Street at GSH1013 (Photo Taken August 9, 2013)



Image 220: Area of No Archaeological Potential – Disturbed Lands at Huron Street at GSH1013 (Photo Taken August 9, 2013; Facing North)


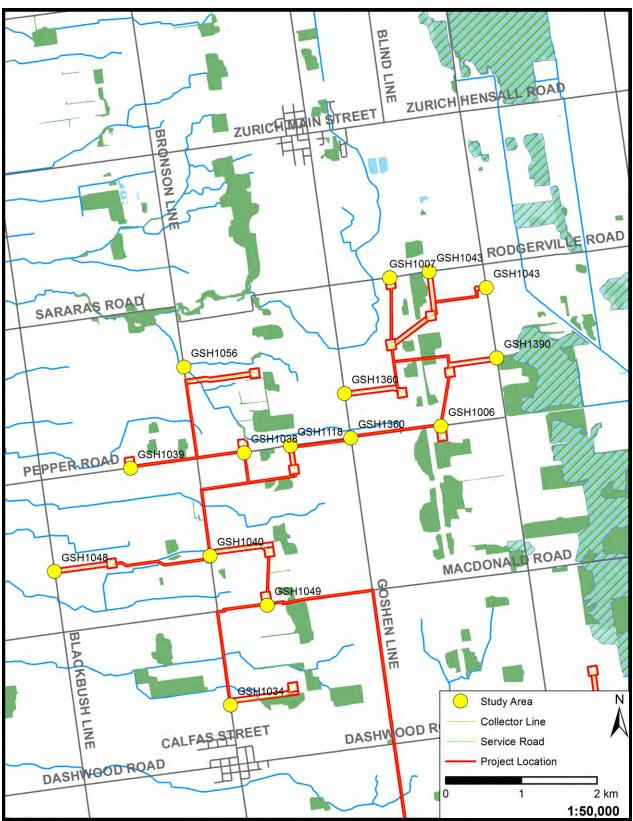


Image 221: Sample of Artifacts from Location 64 (1: Machine Made Bottle; 2: Enameled Label; 3: Plain Stoneware; 4: Northrop & Lyman Company; 5: Selkirk Chert Multi-Tool; 6: Plain Porcelaneous Ware; 7: Cut Nail)

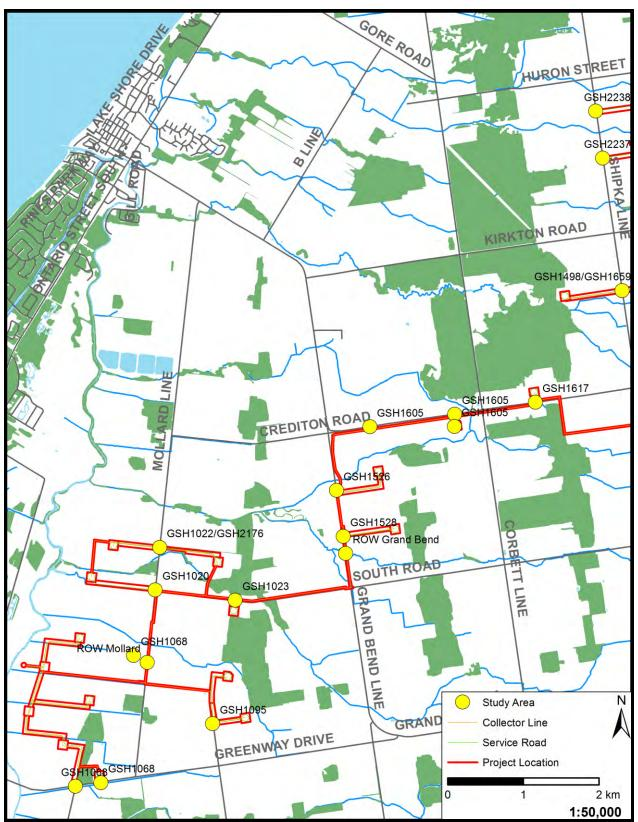
6.0 MAPS



Map 1: Location of the Study Area in the Province of Ontario (NRC 2004)



Map 2: View of the Northern Part of the Project Location (Produced by ARA under licence from Ontario MNR, © Queens Printer 2013)



Map 3: View of the Southwestern Part of the Project Location (Produced by ARA under licence from Ontario MNR, © Queens Printer 2013)