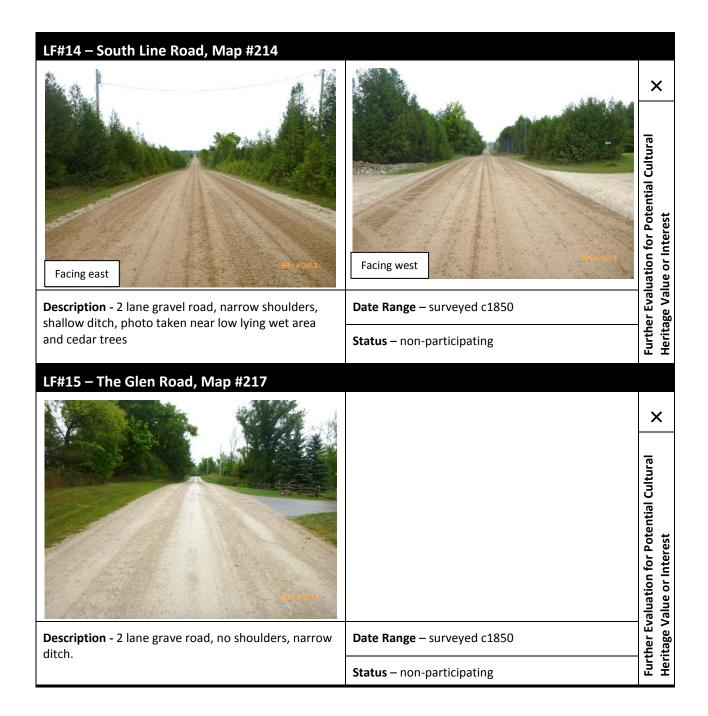
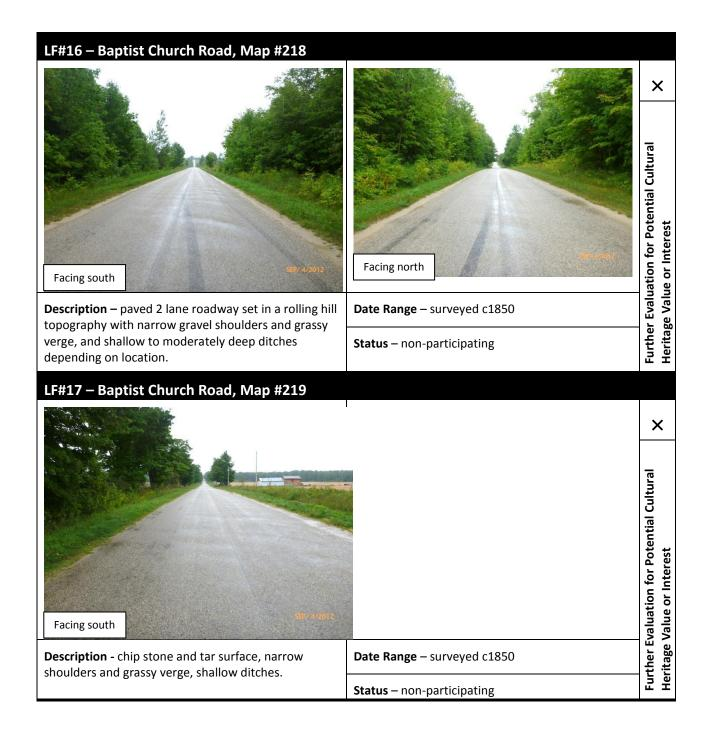
LF#12 – Boot Jack Ranch Road, Map #210		×
Facing south		Further Evaluation for Potential Cultural Heritage Value or Interest
Description – 2 lane gravel road, the ditches are deep and wide in this area, and the road has obviously been built up in low areas. Narrow grassy shoulders	Date Range – surveyed c1850 Status – non-participating	Further Ev Heritage V
LF#13 – South Line Road, Map #213		
Facing east		Further Evaluation for Potential Cultural X Heritage Value or Interest
Description - 2 lane gravel road, no shoulders, shallow ditch	Date Range – surveyed c1850	ier Eva age Va
	Status – non-participating	Furth Herit

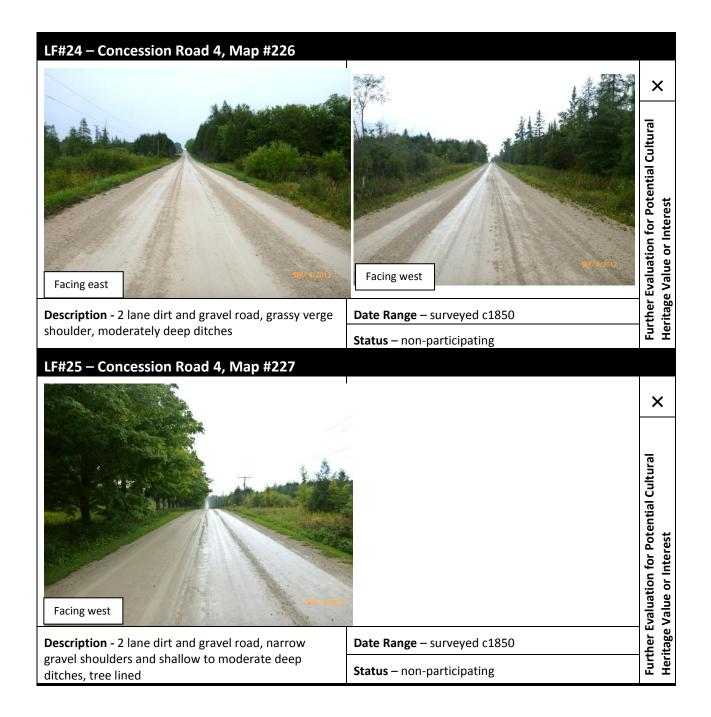




LF#18 – Grey Road 23, Map #220		
		×
		Further Evaluation for Potential Cultural Heritage Value or Interest
Description - chip stone and tar, 2 lane roadway, narrow gravel shoulders and shallow ditches, gently	Date Range – surveyed c1850	rther Ev eritage V
rolling hill topography.	Status – non-participating	Fu He
LF#19 – Grey Road 23, Map #221		
		tial Cultural ×
Facing south		valuation for Potential Cultura /alue or Interest
Facing south Description - chip stone and tar, 2 lane roadway, narrow gravel shoulders and shallow ditches, gently rolling hill topography	Date Range – surveyed c1850	Further Evaluation for Poten Heritage Value or Interest

LF#20 – Grey Road 23, Map #222		×
Facing south		Further Evaluation for Potential Cultural Heritage Value or Interest
Description - 2 lane roadway, chip stone and tar,	Date Range – surveyed c1850	ther Ev itage /
narrow gravel shoulders and shallow ditches, gently rolling hill topography	Status – non-participating	Fur Her
LF#21 – Grey Road 23, Map #223		
Facing south	Facing north	Further Evaluation for Potential Cultural X Heritage Value or Interest
Description - 2 lane roadway, chip stone and tar,	Date Range – surveyed c1850	ther Eval itage Va
narrow gravel shoulders and shallow ditches, gently rolling hill topography and level areas.	Status – non-participating	Fur Her

LF#22 – Concession Road 4, Map #224		
Facing east	Facing west	Further Evaluation for Potential Cultural X Heritage Value or Interest
Description - 2 lane gravel roadway, with no shoulders, grassy verge, and no ditches to shallow ditches, relatively level topography LF#23 – Concession Road 4, Map #225	Date Range – surveyed c1850 Status – non-participating	Further E Heritage
		×
Facing east		Further Evaluation for Potential Cultural Heritage Value or Interest
Description - 2 lane gravel road, grassy verge shoulders and shallow to moderate ditches, lined with	Date Range – surveyed c1850	ther Ev ritage V
hardwood trees, gently rolling topography	Status – non-participating	Fur Hei



LF#26 – Concession Road 4, Map #228		
Facing west		×
	Facing east	Further Evaluation for Potential Cultural Heritage Value or Interest
Description - 2 lane dirt and gravel road, narrow gravel shoulders, shallow to moderate deep ditches, tree lined, rolling hill topography	Date Range – surveyed c1850 Status – non-participating	Further Ev Heritage /
LF#27 – Concession Road 4, Map #229		
		×
Facing east		Further Evaluation for Potential Cultural Heritage Value or Interest
Description - 2 lane dirt and gravel roadway, narrow	Date Range – surveyed c1850	ther 'itage
gravel shoulders, shallow to moderately deep ditches, relatively level topography in this area	Status – non-participating	Fur Hei



Description – The cultural landscape reflects the rural land use for wood lots, crop fields, animal pasture, and houses and buildings associated with the agricultural activities. Initially lots north of the Durham Road were divided into 50 acre plots. The lots in the study area to the east of Durham, including Concessions I, II, and III both north of Durham Road (NDR) and south of Durham Road (SDR) were surveyed in 1848. Concessions 4-15 NDR were surveyed two years later in 1850 and divided into 100 acre lots. The initial survey and lot pattern is still very visible on the landscape. The houses were originally constructed so that they fronted onto the concession roads, usually in the middle of the lot, creating a somewhat regular repetition of fields and farmsteads. Not until the 20th century were any residences built along the side roads. The cultural landscape is typical of the rural countryside found in much of this part of western Ontario.

Date Range – post mid-19 th century	Status – not applicable
Potential Cultural Heritage Value or Interest (O.Reg 9/06)	Heritage Attributes – not applicable
Design Value or Physical Value – none Historical Value or Associative Value –none	Potential Impacts – not applicable
Contextual Value – none	Mitigation Recommended – none required

INVENTORY B – BUILT FEATURES

BF#1 – 384167 Concession Road 4, Map #1		
	Description - Also known as "Belmoro" by residents. This is a modern construction, with 2 door garage, stone façade.	Potential X e or Interest
	Date Range – post 1972	on for e Valu
AUG/22/02	Status – non-participating	Further Evaluation for Potential Cultural Heritage Value or Interest
BF#2 – 384148 Concession Road 4, Map #2		
	Description - This is a 2 storey vinyl clad house with two additions. It is vernacular and appears that the main entrance way has changed to an alternate location. The barn has vertical wood planks, a metal roof, and a fieldstone foundation. It appears to be a bank barn. There is an open area at the lower level, which may once have been enclosed. There is a threshing or mow floor. The barn is in general disrepair with missing vertical planking and missing roof parts.	Further Evaluation for Potential
	Date Range – 1860s to 1890s	r Eval
AUG/22/2012	Status – participating	Furthe Cultura
Potential Cultural Heritage Value or Interest (O.Reg 9/06) Design Value or Physical Value – House is representative of a simple vernacular style or type found in rural southwestern Ontario in mid to late 19 th century.	Heritage Attributes – house: simple vernacular design, minimal decorative features, location re to the road and barn	
Historical Value or Associative Value - none Contextual Value – House contributes to character of the	Potential Impacts – none	
rural landscape of the Municipality of West Grey.	Mitigation Recommended – none required	