

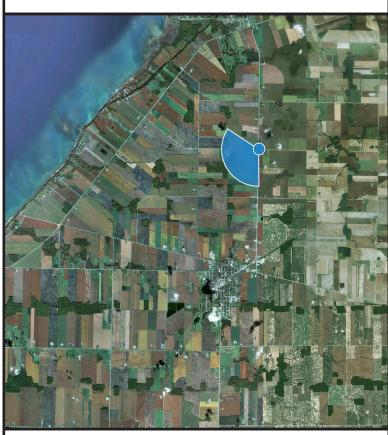
Viewpoint 05 - Rawlings & Proof Line, looking Southwest - Existing View

SUNCOR ENERGY

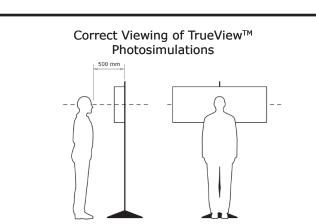
Suncor Cedar Point Wind Farm

Viewpoint 05 Rawlings & Proof Line, looking Southwest

Viewpoint Location



Easting Position:	419927.6
Northing Position:	4776682.1
Elevation of Viewpoint Position (m): 209	
Height of Camera Above Ground (m): 1.65	
Date of Photography:	12-December-2012 at 12:28pm
Orientation of View:	SW
Horizontal Field of View	124°
Vertical Field of View:	55°



NOTES:

Viewpoint locations have been precision surveyed by Callon Dietz Unit 1 – 41 Adelaide Street N, London Ontario

Projection/Zone/Datum: UTM zone 17 (84W-78W - Northen Hemisphere NAD83)

Elevations are above Mean Sea Level (NAVD 88)

Units are in meters unless otherwise stated.

No part of this photosimulation shall be altered in any way.

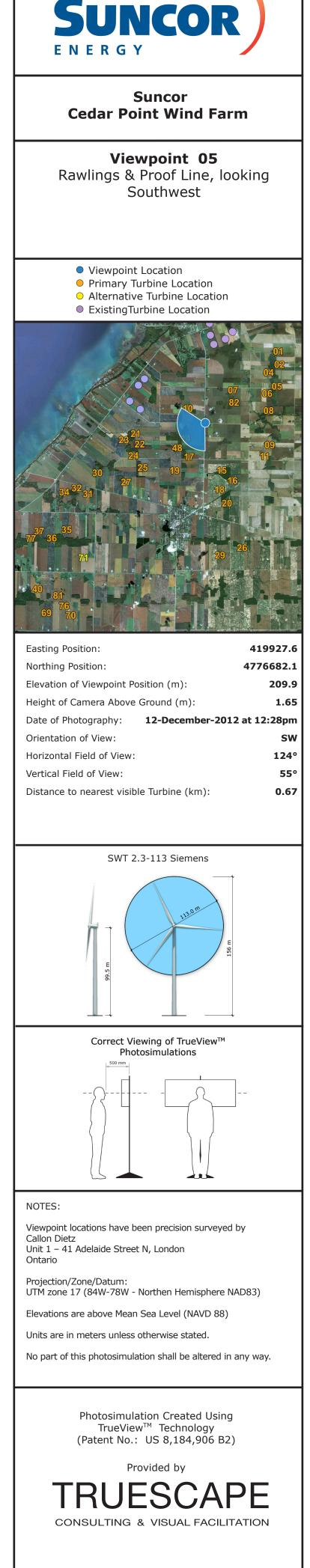
Photosimulation Created Using TrueView[™] Technology (Patent No.: US 8,184,906 B2)



For on-screen display: Scale bar to be 101.6 mm wide Viewing distance 50 cm



Viewpoint 05 - Rawlings & Proof Line, looking Southwest - Proposed View



For on-screen display: Scale bar to be 101.6 mm wide Viewing distance 50 cm