Stantec

SUNCOR ENERGY CEDAR POINT WIND POWER PROJECT CONSULTATION REPORT

Appendix G

Visual Simulations

TRUESCAPE CONSULTING & VISUAL FACILITATION



www.truescape.com

Viewpoint Locations





Viewpoint 01 - Bonnie Doon Golf Club, looking Northeast - Existing View



Viewpoint 01 - Bonnie Doon Golf Club, looking Northeast - Proposed View





Viewpoint 01 Bonnie Doon Golf Club, looking Northeast


- Viewpoint Location
 Primary Turbine Location
 Alternative Turbine Location
 ExistingTurbine Location





Photosimulation Created Using TrueView™ Technology (Patent No.: US 8,184,906 B2)







Viewpoint 01 - Bonnie Doon Golf Club, looking Northeast - Proposed View showing visible Primary Turbines identified



Viewpoint 01 Bonnie Doon Golf Club, looking Northeast

- Viewpoint Location
 Primary Turbine Location
 Alternative Turbine Location
 ExistingTurbine Location





Vertical Field of View:

Photosimulation Created Using TrueView™ Technology (Patent No.: US 8,184,906 B2)







Viewpoint 01 - Bonnie Doon Golf Club, looking Northeast - Proposed View showing visible Alternative Turbines identified



Viewpoint 01 Bonnie Doon Golf Club, looking Northeast

- Viewpoint Location
 Primary Turbine Location
 Alternative Turbine Location
 ExistingTurbine Location



Vertical Field of View:



Photosimulation Created Using TrueView™ Technology (Patent No.: US 8,184,906 B2)



Viewpoint 02 - Highland Glen, looking Southeast - Existing View



Viewpoint 02 - Highland Glen, looking Southeast - Proposed View





Viewpoint 02 Highland Glen, looking Southeast


- Viewpoint Location
 Primary Turbine Location
 Alternative Turbine Location
 ExistingTurbine Location



Horizontal Field of View Vertical Field of View:



Photosimulation Created Using TrueView™ Technology (Patent No.: US 8,184,906 B2)





Viewpoint 02 Highland Glen, looking Southeast

- Viewpoint Location
 Primary Turbine Location
 Alternative Turbine Location
 ExistingTurbine Location



Vertical Field of View:



Photosimulation Created Using TrueView™ Technology (Patent No.: US 8,184,906 B2)







Viewpoint 02 - Highland Glen, looking Southeast - Proposed View showing visible Alternative Turbines identified



Viewpoint 02 Highland Glen, looking Southeast

- Viewpoint Location
 Primary Turbine Location
 Alternative Turbine Location
 ExistingTurbine Location



	II BOOK TO THE TAIL OF THE SECOND	the state of the same	THE REAL PROPERTY.
	Easting Position:		409985.9
	Northing Position:		4772766.3
	Elevation of Viewpoint Position (m): Height of Camera Above Ground (m):		196.9
			1.65
	Date of Photography:	12-December-201	2 at 9:14an
	Orientation of View:		SE
	Horizontal Field of View:		124
	Vertical Field of View:		55*
1	Distance to nearest visible	Turbine (km):	1.39

Photosimulation Created Using TrueView™ Technology (Patent No.: US 8,184,906 B2)



Viewpoint 03 - Fuller Road, looking North - Existing View



Viewpoint 03 - Fuller Road, looking North - Proposed View




Viewpoint 03 Fuller Road, looking North



Vertical Field of View:

Photosimulation Created Using TrueView™ Technology (Patent No.: US 8,184,906 B2)





Viewpoint 03 Fuller Road, looking North

- Viewpoint Location
 Primary Turbine Location
 Alternative Turbine Location
 ExistingTurbine Location



Orientation of View: Vertical Field of View:



Photosimulation Created Using TrueView™ Technology (Patent No.: US 8,184,906 B2)



Viewpoint 04 - North Forest, looking Northwest - Existing View



Viewpoint 04 - North Forest, looking Northwest - *Proposed View*






Viewpoint 04 North Forest, looking Northwest

- Viewpoint Location
 Primary Turbine Location
 Alternative Turbine Location
 ExistingTurbine Location



Orientation of View: Horizontal Field of View: Vertical Field of View:

Photosimulation Created Using TrueView™ Technology (Patent No.: US 8,184,906 B2)



SUNCOR

Viewpoint 04 North Forest, looking Northwest

- Viewpoint Location
 Primary Turbine Location
 Alternative Turbine Location
 ExistingTurbine Location



Orientation of View Vertical Field of View:

Photosimulation Created Using TrueView™ Technology (Patent No.: US 8,184,906 B2)





Viewpoint 04 - North Forest, looking Northwest - Proposed View showing visible Alternative Turbines identified



Viewpoint 04 North Forest, looking Northwest





Orientation of View: Vertical Field of View:

Photosimulation Created Using TrueView™ Technology (Patent No.: US 8,184,906 B2)

Provided by



Viewpoint 05 - Rawlings & Proof Line, looking Southwest - Existing View



Viewpoint 05 - Rawlings & Proof Line, looking Southwest - Proposed View





Viewpoint 05 Rawlings & Proof Line, looking Southwest


- Viewpoint Location
 Primary Turbine Location
 Alternative Turbine Location
 ExistingTurbine Location



Horizontal Field of View Vertical Field of View:



Photosimulation Created Using TrueView™ Technology (Patent No.: US 8,184,906 B2)



Viewpoint 05 - Rawlings & Proof Line, looking Southwest - Proposed View showing visible Primary Turbines identified

SUNCOR

Suncor Cedar Point Wind Farm

Viewpoint 05 Rawlings & Proof Line, looking Southwest

- Viewpoint Location
 Primary Turbine Location
 Alternative Turbine Location
 ExistingTurbine Location



Orientation of View: Vertical Field of View:



Photosimulation Created Using TrueView™ Technology (Patent No.: US 8,184,906 B2)

Provided by





Viewpoint 05 - Rawlings & Proof Line, looking Southwest - Proposed View showing visible Alternative Turbines identified



Viewpoint 05 Rawlings & Proof Line, looking Southwest

- Viewpoint Location
 Primary Turbine Location
 Alternative Turbine Location
 ExistingTurbine Location



Vertical Field of View:

Photosimulation Created Using TrueView™ Technology (Patent No.: US 8,184,906 B2)

Provided by



Viewpoint 06 - Lakeshore & Proof Line, looking Southeast - Existing View



Viewpoint 06 - Lakeshore & Proof Line, looking Southeast - Proposed View



Viewpoint 06 Lakeshore & Proof Line, looking Southeast


- Viewpoint Location
 Primary Turbine Location
 Alternative Turbine Location
 ExistingTurbine Location



Vertical Field of View:



Photosimulation Created Using TrueView™ Technology (Patent No.: US 8,184,906 B2)



Viewpoint 06 - Lakeshore & Proof Line, looking Southeast - Proposed View showing visible Primary Turbines identified



Suncor Cedar Point Wind Farm

Viewpoint 06 Lakeshore & Proof Line, looking Southeast

- Viewpoint Location
 Primary Turbine Location
 Alternative Turbine Location
 ExistingTurbine Location



Height of Camera Above Ground (m): Orientation of View: Vertical Field of View:

Photosimulation Created Using TrueView™ Technology (Patent No.: US 8,184,906 B2)

Provided by







Viewpoint 06 - Lakeshore & Proof Line, looking Southeast - Proposed View showing visible Alternative Turbines identified



Viewpoint 06 Lakeshore & Proof Line, looking Southeast

- Viewpoint Location
 Primary Turbine Location
 Alternative Turbine Location
 ExistingTurbine Location



Height of Camera Above Ground (m): Orientation of View: Vertical Field of View:

Photosimulation Created Using TrueView™ Technology (Patent No.: US 8,184,906 B2)

Provided by



Viewpoint 07 - NE project, looking South - Existing View



Viewpoint 07 - NE project, looking South - Proposed View




Viewpoint 07 NE project, looking South

- Viewpoint Location
 Primary Turbine Location
 Alternative Turbine Location
 ExistingTurbine Location



Horizontal Field of View: Vertical Field of View:

Photosimulation Created Using TrueView™ Technology (Patent No.: US 8,184,906 B2)



Viewpoint 07 - NE project, looking South - Proposed View showing visible Primary Turbines identified



Viewpoint 07 NE project, looking South

- Viewpoint Location
 Primary Turbine Location
 Alternative Turbine Location
 ExistingTurbine Location



Orientation of View: Vertical Field of View:

Photosimulation Created Using TrueView™ Technology (Patent No.: US 8,184,906 B2)