



Treaty Boundary

LEGEND

Approximate Location of Study Area

Treaty No. 381, Volume 3 (May 9th, 1781): Mississauga and Chippewa
Crawford's Purchase (Oct. 9th, 1783): Algonquin and Iroquois
Crawford's Purchase (Oct. 9th, 1783): Mississauga
Crawford's Purchases (1784, 1787, 1788): Mississauga
John Collins' Purchase (1785): Chippewa
Treaty No. 2 (May 19th, 1790): Odawa, Chippewa, Pottawatomi, and Huron
Treaty No. 3 (Dec. 2nd, 1792): Mississauga
Haldimand Tract: from the Crown to the Mohawk (1793)
Tyendinaga: from the Crown to the Mohawk (1793)
Treaty No. 3¾ (Oct. 24th, 1795): from the Crown to Joseph Brant
Treaty No. 5 (May 22nd, 1798): Chippewa
Treaty No. 6 (Sep. 7th, 1796): Chippewa
Treaty No. 7 (Sep. 7th, 1796): Chippewa
Treaty No. 13 (Aug. 1st, 1805): Mississauga
Treaty No. 13A (Aug. 2nd, 1805): Mississauga
Treaty No. 16 (Nov. 18th, 1815): Chippewa
Treaty No. 18 (Oct. 17th, 1818): Chippewa
Treaty No. 19 (Oct. 28th, 1818): Chippewa
Treaty No. 20 (Nov. 5th, 1818): Chippewa
Treaty No. 21 (Mar. 9th, 1819): Chippewa
Treaty No. 27 (May 31st, 1819): Mississauga
Treaty No. 271/2 (Apr. 25th, 1825): Ojibwa and Chippewa
Treaty No. 35 (Aug. 13th, 1833): Wyandot or Huron
Treaty No. 45 (Aug. 9th, 1836): Chippewa and Odawa
Treaty No. 451/2 (Aug. 9th, 1836): Saugeen
Treaty No. 57 (Jun. 1st, 1847): Iroquois of St. Regis
Treaty No. 61, Robinson Treaty (Sep. 9th, 1850): Ojibwa
Treaty No. 72 (Oct. 30th, 1854): Chippewa
Treaty No. 82 (Feb. 9th, 1857): Chippewa
Williams Treaty (Oct. 31st and Nov. 15th, 1923): Chippewa and Mississauga
Williams Treaty (Oct. 31st, 1923): Chippewa

NOTES

THIS DRAWING IS SCHEMATIC ONLY AND IS TO BE READ IN CONJUNCTION WITH ACCOMPANYING TEXT. ALL LOCATIONS ARE APPROXIMATE.

REFERENCE

1. Base Data - MNR NRVIS, obtained 2004, CANMAP v2006.4

2. Treaty Boundary - Approximate Treaty Boundary was created by Golder Associates Ltd. Jan. 2009.

MORRIS, J.L. 1943. Indians Of Ontario. Reprinted 1964. Department Of Lands And Forests, Toronto.

Produced by Golder Associates Ltd. under licence from Ontario Ministry of Natural Resources, © Queens Printer 2008 Projection: Transverse Mercator Datum: NAD 83



PROJECT STAGE 2 ARCHAEOLOGICAL ASSESSMENT ADDITIONAL FIELD WORK BORNISH WIND ENERGY CENTRE MIDDLESEX COUNTY, ONTARIO

TITLE

TREATY BOUNDARIES BASED ON MORRIS 1943

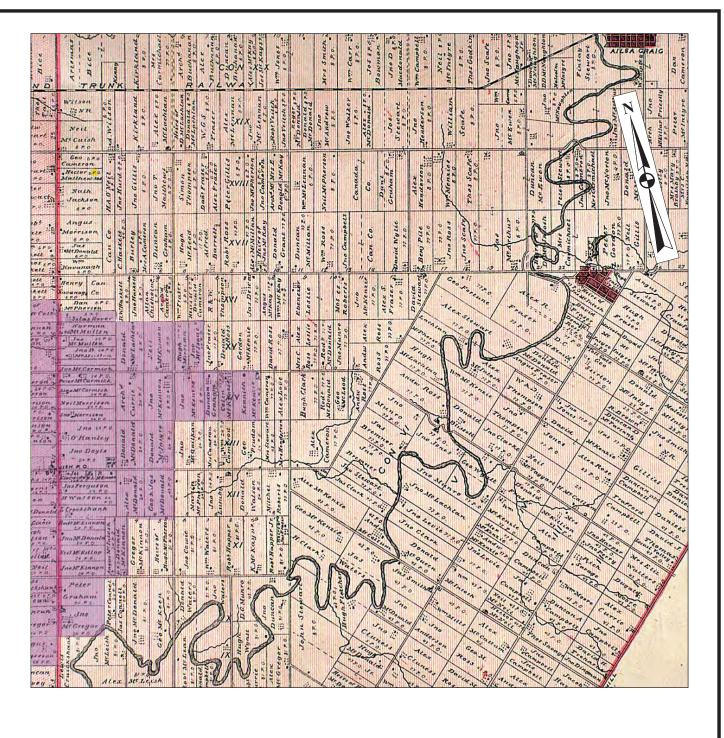
AT B	PROJECT No.11-1154-0030-2000			1:2,500,000	REV. 0.0
	DESIGN	JMC	15 Dec. 2008		
Golder	GIS	JMC	23 Jan. 2009	FIGURE	- ^
	CHECK	SWJM	2 Feb. 2012	FIGURE	L Z
Mississauga, Ontario	REVIEW				

1 1 1 1 1 1 1 1 1 1 1 1 1 1 1 1 1 1 1	stant Burnty Corto Alarts C ero ero Bunington Cranparts C	The Light of Mrs Cluight of Can Co. 6 Fras Frantion Pras Frantion Schoffenk Schoffenk	Amos III- Maskintur Maskintur X X X X X X X X X X X X X	Attest The Attest of Attes	Differences M
tin Armore is in Gro parametric and the second seco	The second secon		Antonia Marcock e a Marcock e	· TX: 6 1573日日 5	A Cro
Conton of the state of the stat	Thompson	Henry H. Henry H. Jao Sumpond Sumpond	Auto Jumes E A Martinet === X Merinet Withiam Build	Pleuco	Trend of the second of the sec
Donald W. Blan To The Amore Sources of the Amore So	Construction Co	AL STORY	THE HING OF	Rob Wade	Sector 'S Morre ara, 'S Morre Markett' S' Morre Packett' S' Morre Morre Packett' S' Morre Mor
With Varies of Standard Varianteel Standard	Oliteer WW (Dumus Khykpatri XM (A') And B'ren A') And B'ren A') And B'ren A') A' (A') A' (A') A') A' (A') A') A') A') A') A') A') A') A') A')	Werey M	North North	an a	Ber Hadtel Annange Herre ut J Dat Dagand AN Colle Antrone Antr
Should's Origination of the second se	DISCOLTINE OLIVIAL	tree i con C		Montation of the second	Argune Una Comercan Areas Caller Angue Moreau Angue Moreau Dan Mareau Dan Mareau Una Comercan Mague Moreau Una Comercan Mague Moreau Mague Moreau Mague Moreau Una Comercan Mague Moreau Mague Moreau Moreau Mague Moreau More
Reary James J. C.	ALENGENER JORNAGENER JORNAGENER ALAGULA ALAGUL	No. Donata Mar. Rory Steet Ano Ano Ano	N. N. S.	are of all Development all Development Areas Ar	Jan Johnson Jan Johnson Jan Parts Jan State Jan Sta
Can Co Dancar III - Son 2. Stansy of the Anton Marca Stanson Anton Marca Stanson Anton Marca Anton Marca Anton Anton Marca Anto	The second secon	to an a prove	A A AFFA	Workson (1000 million (100	Fridage Antiparties
Caaman Intura Cana Milachian S	21 3	MFKe creatine The second seco	an billion and and and and and and and and an an an an an an an an an an an an an	rus III III III III III III III III III I	Althe State
Anguagan Anguagan Di Statcher Anguagan Di Statute Tos Statute	Jas Jas auers Jas auers Jas Auers Jas Auers Jas		Con Brand		Martin Micreger and a an
Transferrance and the second	J.N. Cocch	Const Const	and the second	and a second	Harvey 3 5

LEGEND

STUDY AREA

REFERENCE PROJECT STAGE 2 ARCHAEOLOGICAL ASSESSMENT DRAWING BASED ON ADDITIONAL FIELD WORK Page, H.R. & Co. **BORNISH WIND ENERGY CENTRE** 1878 Illustrated Historical Atlas of the County of Middlesex, Ontario. MIDDLESEX COUNTY, ONTARIO H.R. Page & Co., Toronto. TITLE A PORTION OF THE TOWNSHIP OF WEST WILLIAMS IN THE 1878 ILLUSTRATED HISTORICAL ATLAS OF MIDDLESEX COUNTY NOTES 11-1154-0030-2000 FILE No. 1111540030-2000-R02003 PROJECT No. THIS DRAWING IS SCHEMATIC ONLY AND IS TO BE READ SCALE NOT TO SCALE REV. IN CONJUNCTION WITH ACCOMPANYING TEXT. Golder Associates CADD JM Feb. 2/12 ALL LOCATIONS ARE APPROXIMATE. CHECK **FIGURE 3**

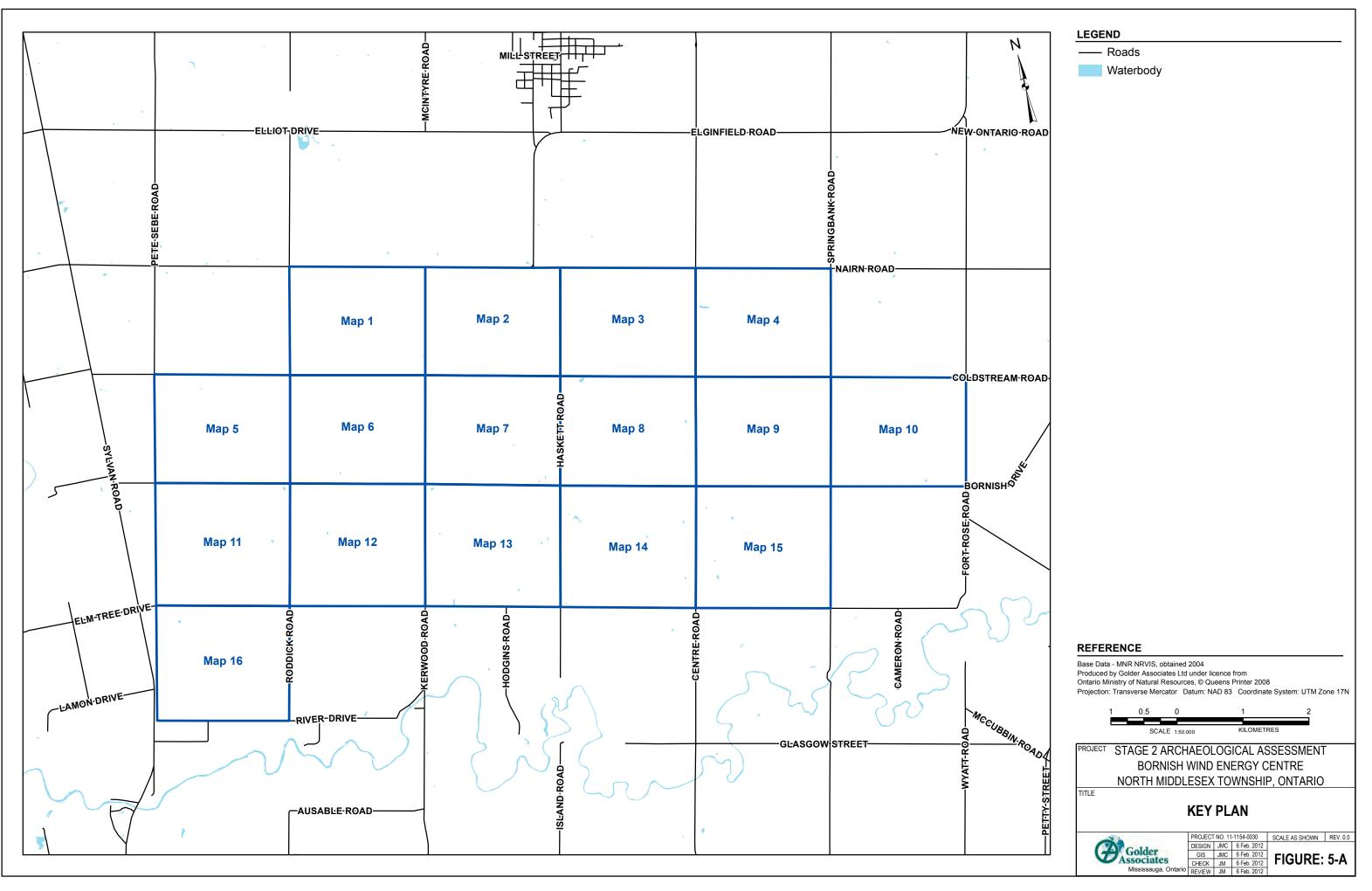


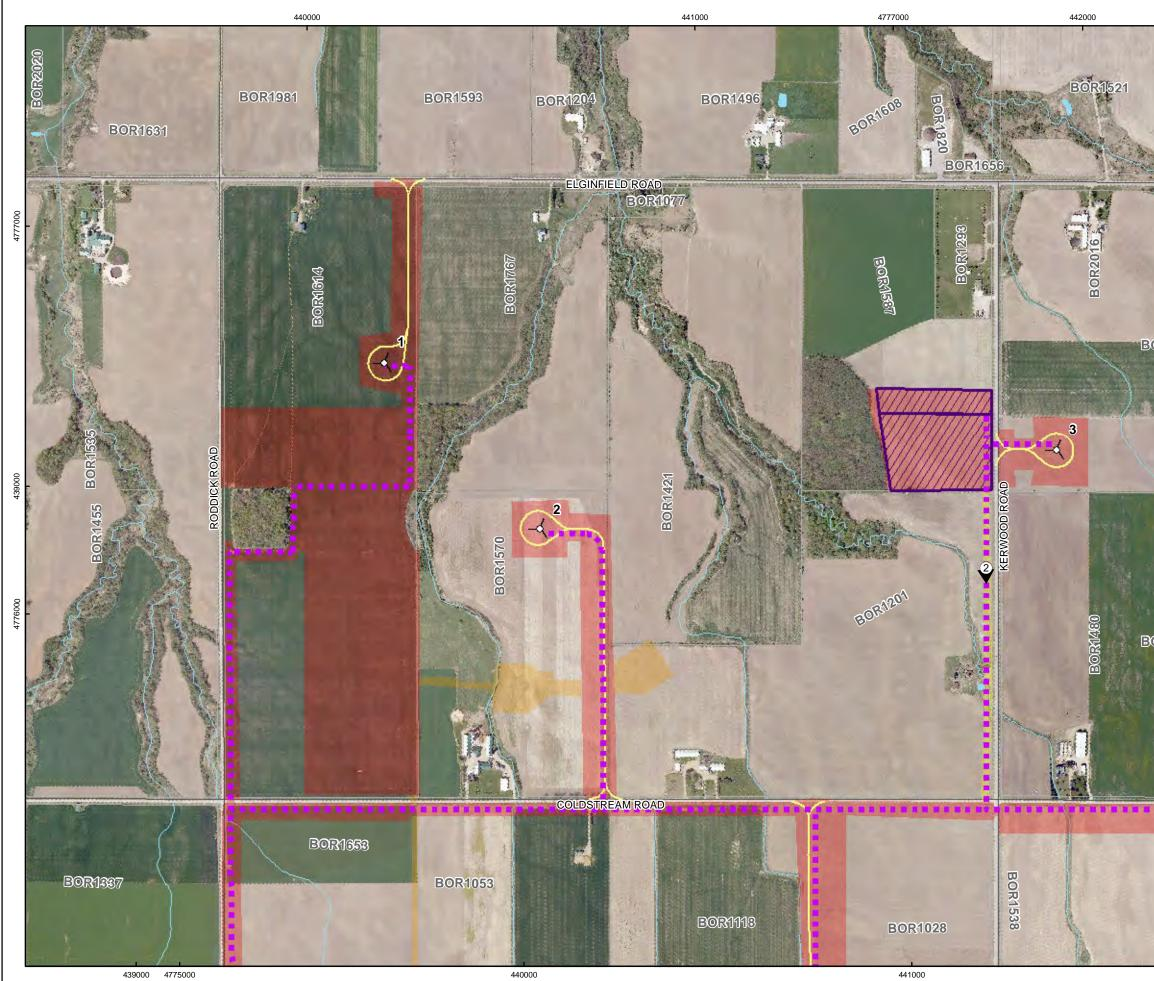
LEGEND

STUDY AREA

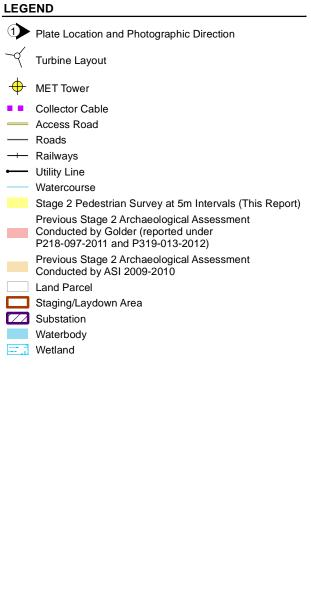
REFERENCE PROJECT STAGE 2 ARCHAEOLOGICAL ASSESSMENT DRAWING BASED ON ADDITIONAL FIELD WORK Page, H.R. & Co. **BORNISH WIND ENERGY CENTRE** 1878 Illustrated Historical Atlas of the County of Middlesex, Ontario. MIDDLESEX COUNTY, ONTARIO H.R. Page & Co., Toronto. TITLE A PORTION OF THE TOWNSHIP OF EAST WILLIAMS IN THE 1878 ILLUSTRATED HISTORICAL ATLAS OF MIDDLESEX COUNTY NOTES ROJECT No. 11-1154-0030-2000 FILE No. 1111540030-2000-R02004 THIS DRAWING IS SCHEMATIC ONLY AND IS TO BE READ SCALE NOT TO SCALE REV. IN CONJUNCTION WITH ACCOMPANYING TEXT. CADD Golder JM Feb. 2/1 CHECK FIGURE 4 Associates

ALL LOCATIONS ARE APPROXIMATE.





N **BOR1852** BOR1477



REFERENCE

Base Data - MNR NRVIS, obtained 2004, CANMAP v2006.4 Produced by Golder Associates Ltd under licence from Ontario Ministry of Natural Resources, © Queens Printer 2008 Projection: Transverse Mercator Datum: NAD 83 Coordinate System: UTM Zone 17N

0	100	200	400	600
	Scale	1:10,000	Me	eters

PROJECT STAGE 2 ARCHAEOLOGICAL ASSESSMENT BORNISH WIND ENERGY CENTRE NORTH MIDDLESEX TOWNSHIP, ONTARIO

TITLE

BOR1228

STAGE 2 SURVEY METHODS

	PROJECT NO. 11-1154-0030			SCALE AS SHOWN	REV. 0.0
	DESIGN	JMC	2 Feb. 2012	FIGURE: 5-01	
Golder Associates Mississauga, Ontario	GIS	BC	26 Jun. 2012		
	CHECK	JM	26 Jun. 2012		
	REVIEW	JM	26 Jun. 2012		