

Figure 3-3: Canadian Greenpower Project (Strathroy A & B) - Results of the Stage 1 Archaeological Assessment

	100	100	200			
Metres						
DATE:	FILE:					
Nov. 12th, 2008	08EA-78_	GP_Stg1Strath	royAB			

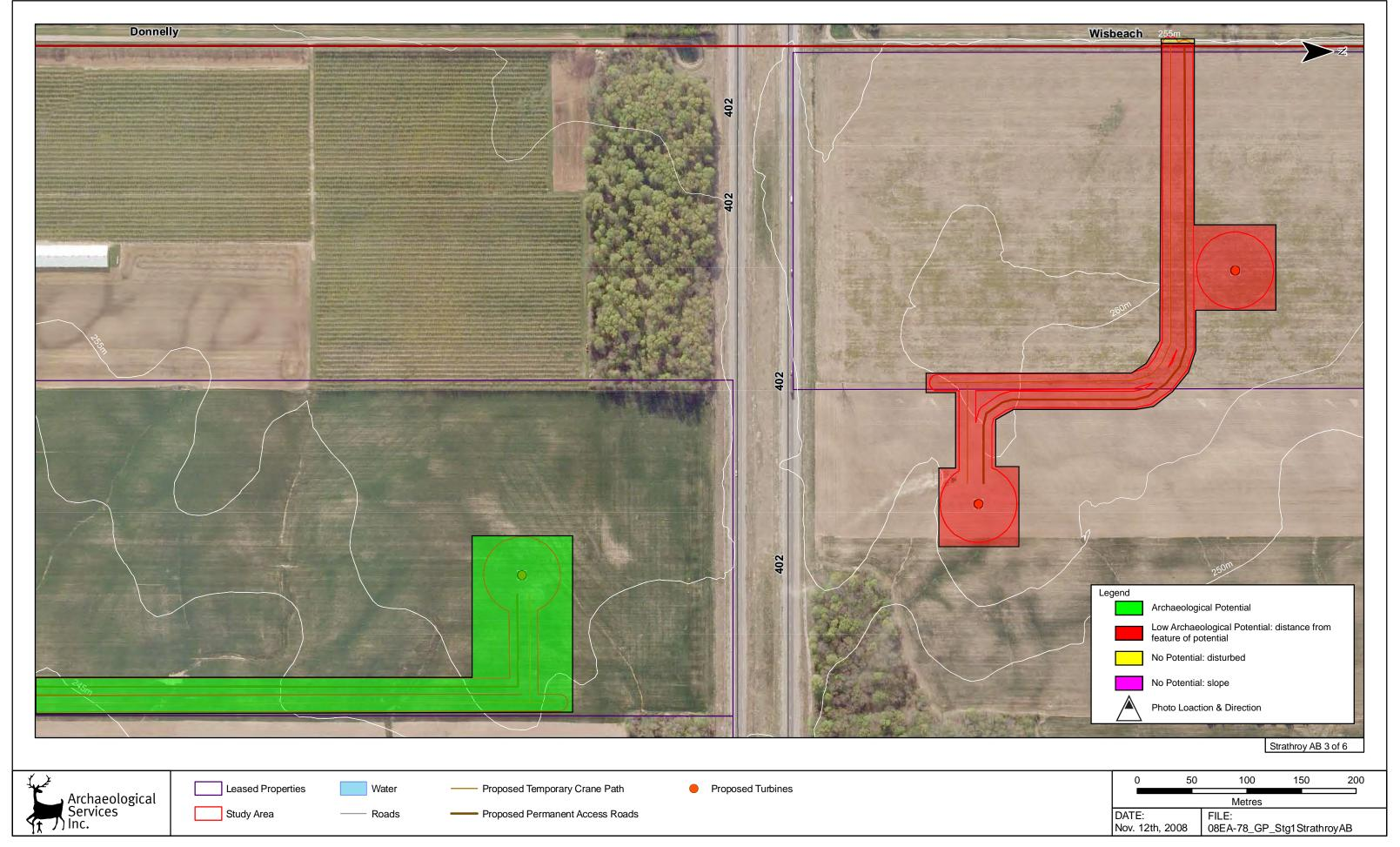


Figure 3-4: Canadian Greenpower Project (Strathroy A & B) - Results of the Stage 1 Archaeological Assessment

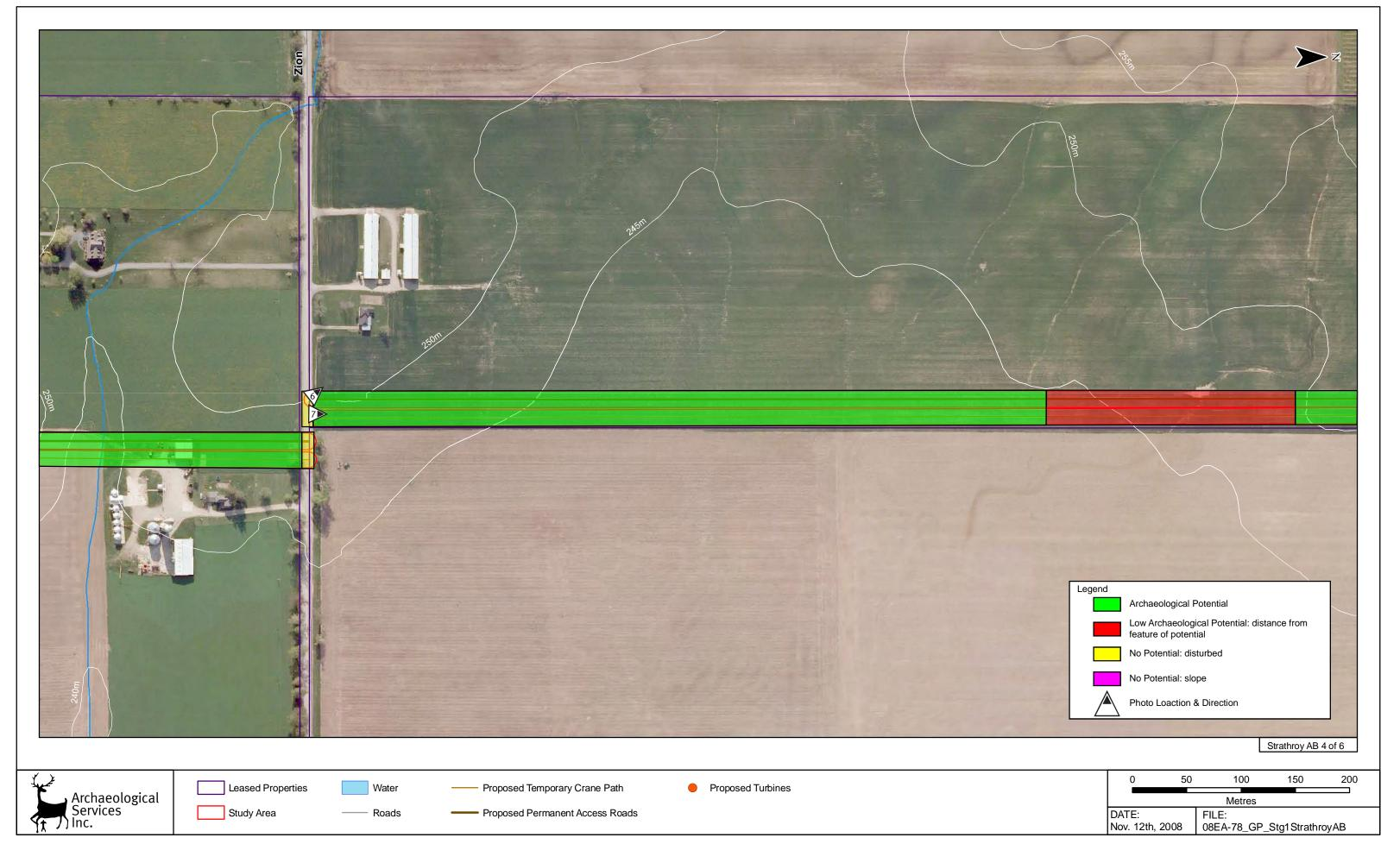


Figure 3-5: Canadian Greenpower Project (Strathroy A & B) - Results of the Stage 1 Archaeological Assessment

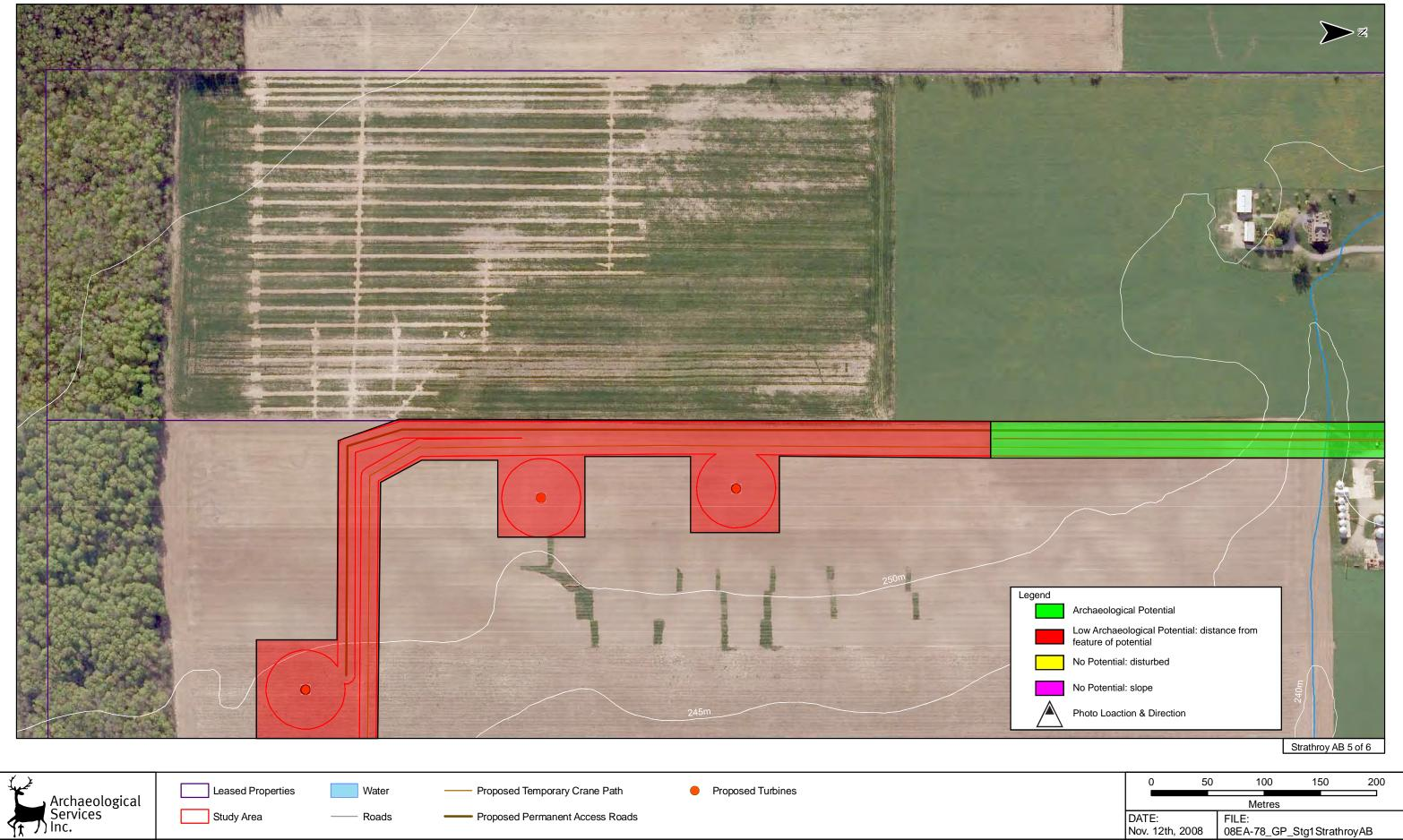


Figure 3-6: Canadian Greenpower Project (Strathroy A & B) - Results of the Stage 1 Archaeological Assessment

0	50	100	150	200		
Metres						
DATE: FILE: Nov. 12th, 2008 08EA-78_GP_Stg1Strat				oyAB		

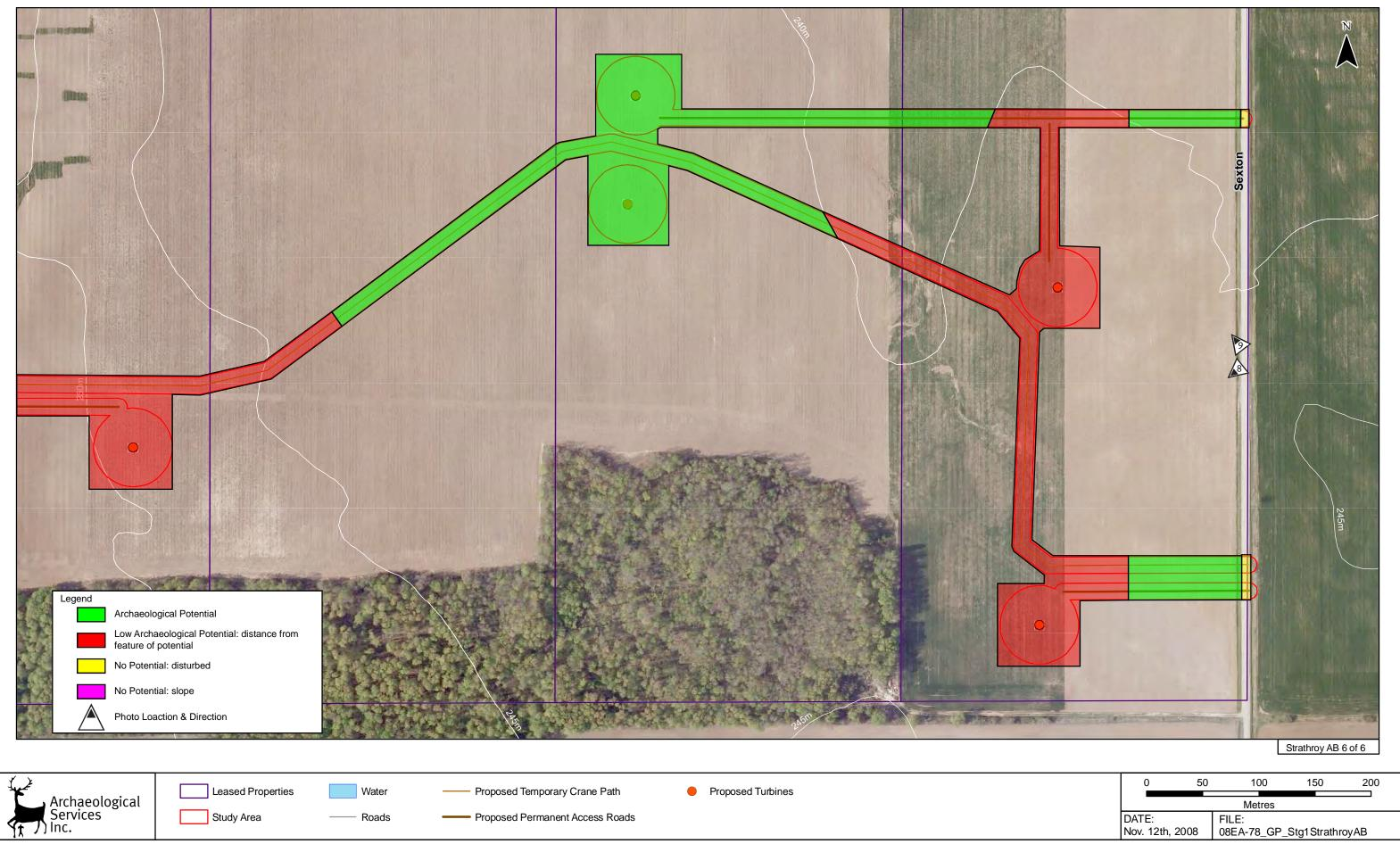


Figure 3-7: Canadian Greenpower Project (Strathroy A & B) - Results of the Stage 1 Archaeological Assessment

0	50	100	150	200		
Metres						
DATE: Nov. 12th, 2		FILE: 08EA-78_GP_Stg1StrathroyAB				



Figure 4-1: Canadian Greenpower Project (Strathroy C) - Results of the Stage 1 Archaeological Assessment