

Figure 2-12: The study area superimposed on a map of the Township of Hay, County of Huron (H. Belden & Co. 1879)



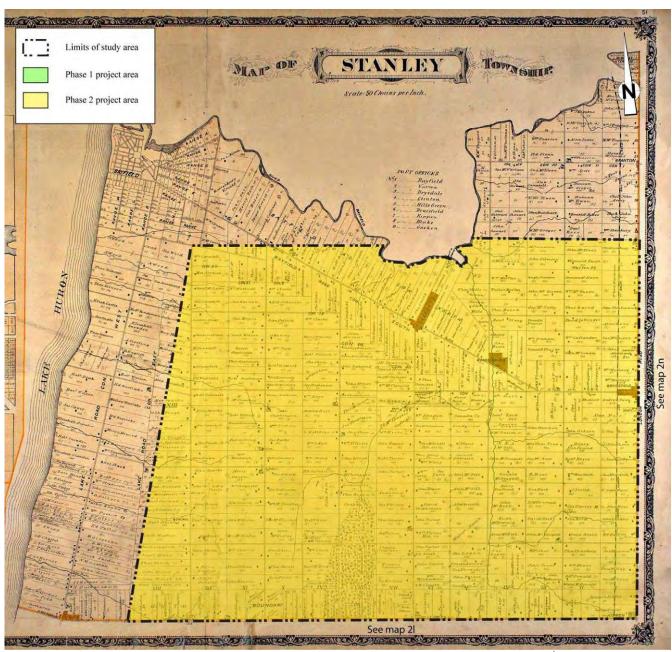


Figure 2-13: The study area superimposed on a map of the Township of Stanley, County of Huron (H. Belden & Co. 1879)



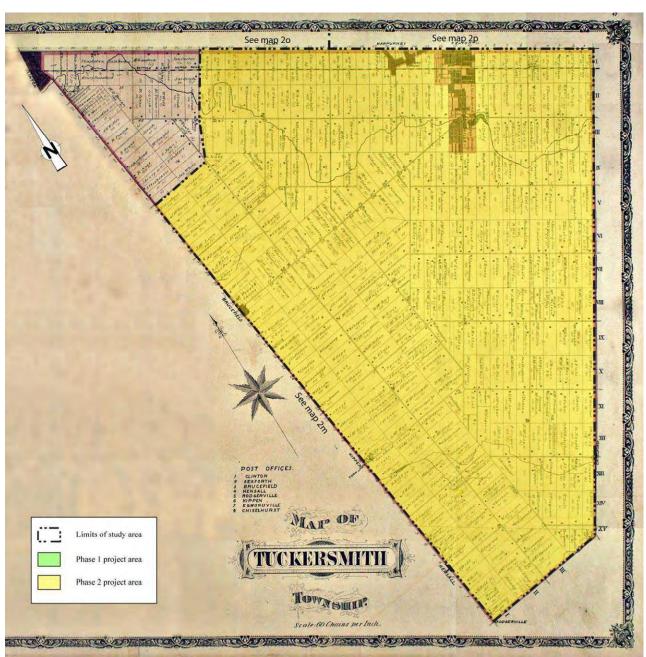


Figure 2-14: The study area superimposed on a map of the Township of Tuckersmith, County of Huron (H. Belden & Co. 1879)



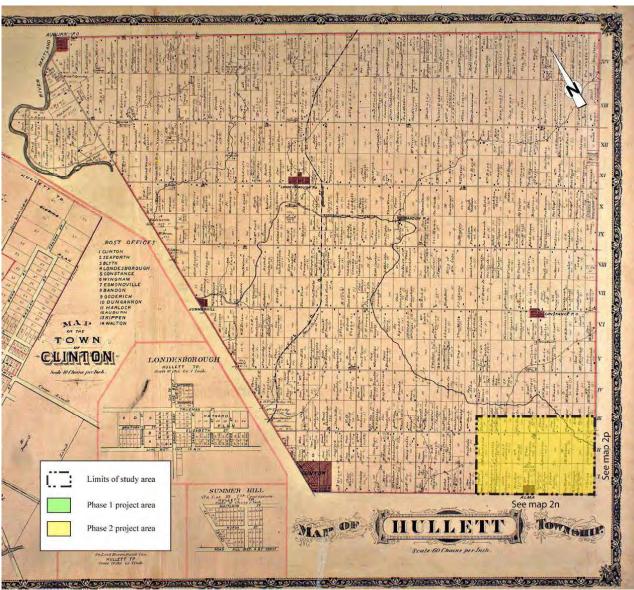


Figure 2-15: The study area superimposed on a map of the Township of Hullett, County of Huron (H. Belden & Co. 1879)

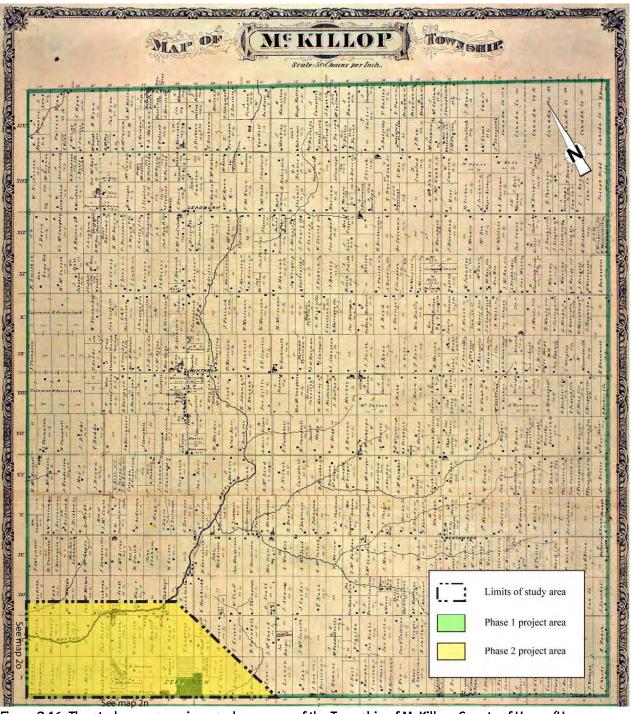


Figure 2-16: The study area superimposed on a map of the Township of McKillop, County of Huron (H. Belden & Co. 1879)



APPENDIX C: Mapping - Results of the Stage 1 Archaeological Assessment



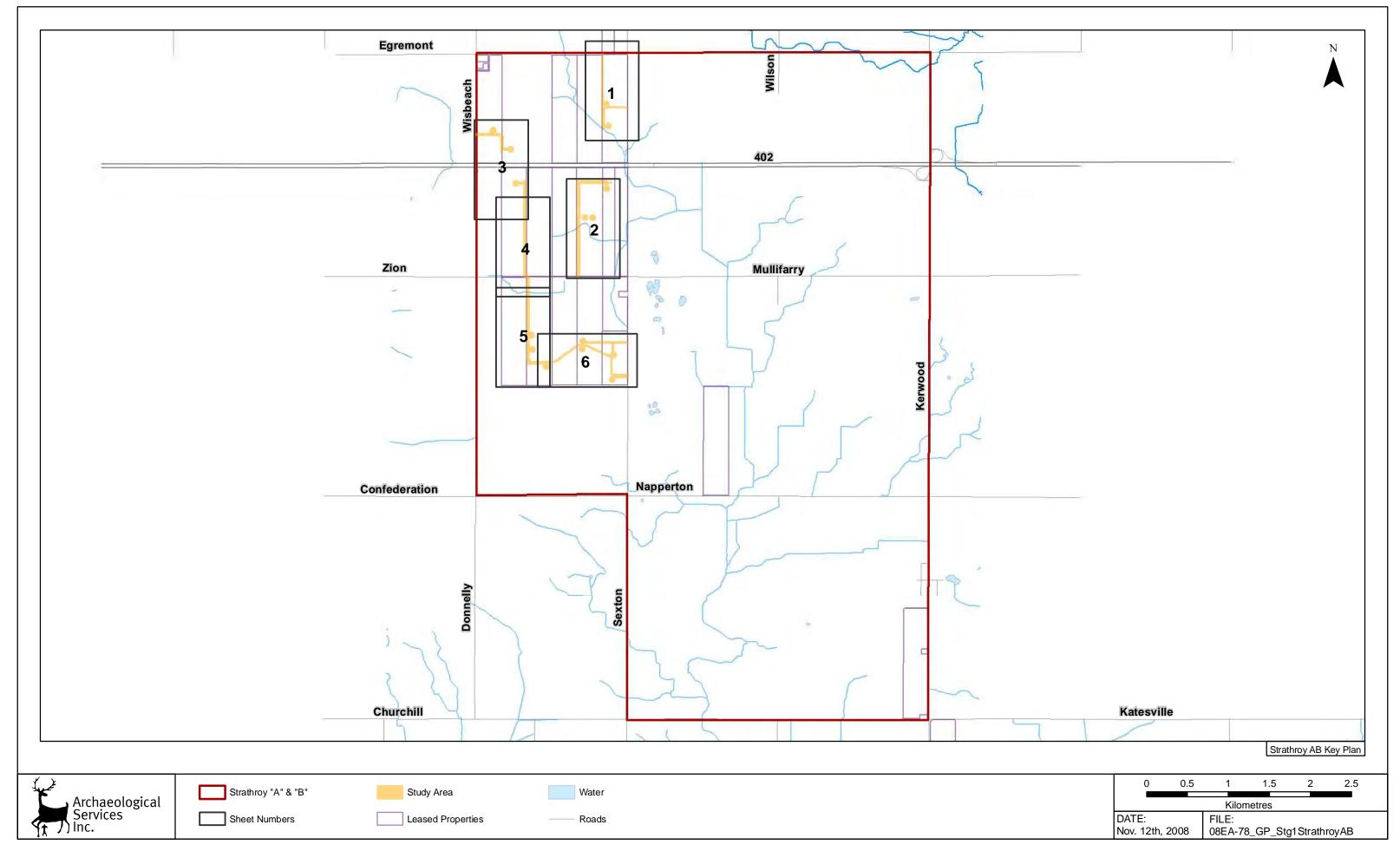


Figure 3-1: Canadian Greenpower Project (Strathroy A & B) - Results of the Stage 1 Archaeological Assessment

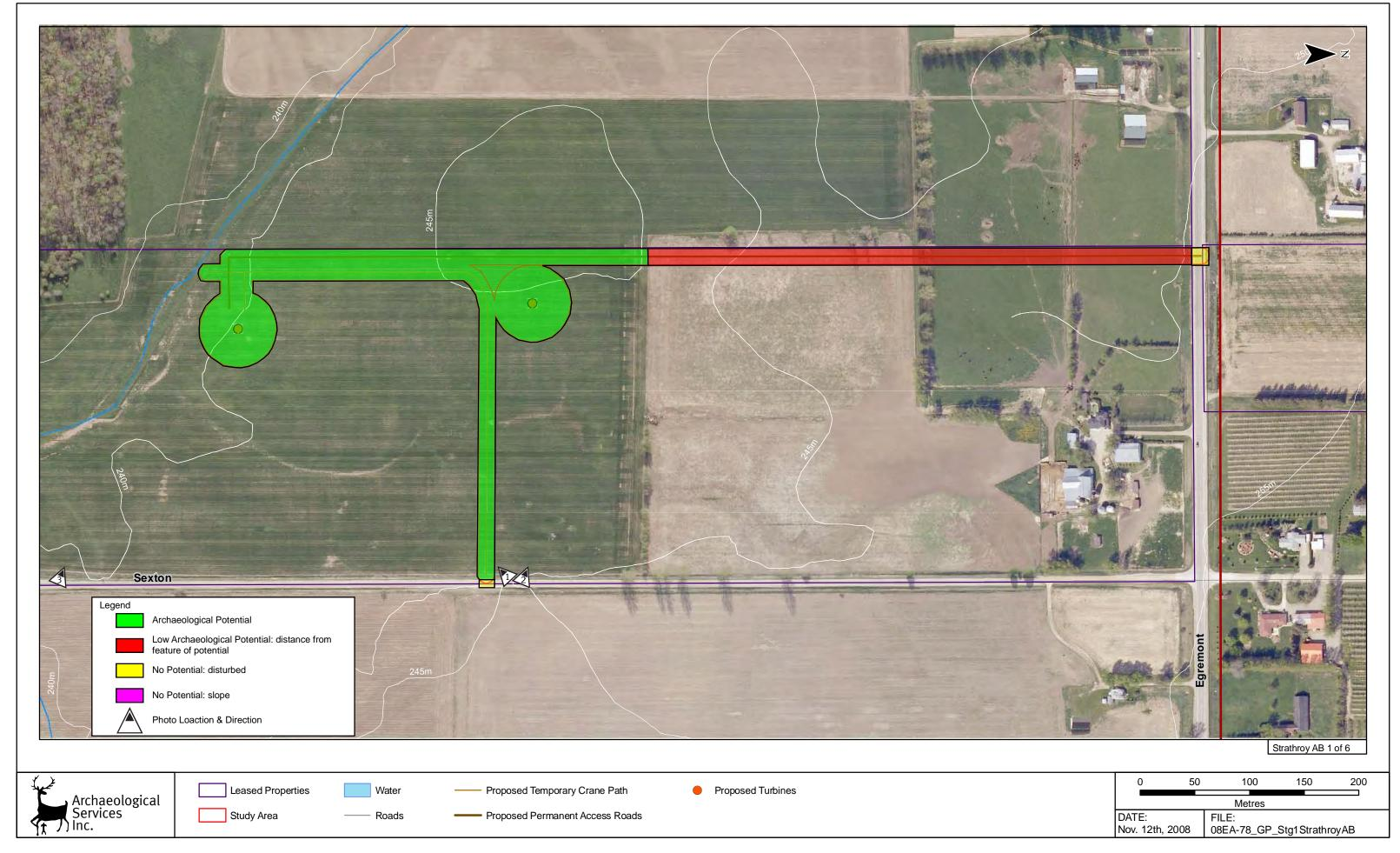


Figure 3-2: Canadian Greenpower Project (Strathroy A & B) - Results of the Stage 1 Archaeological Assessment