

Site #14 Location: 28559 School Road Lot: 15 Concession: 2, S.E.R.



# HOUSE

Date: mid-late 19<sup>th</sup> century Description: Two storey painted brick; low pitch gable end roof, modern addition at rear

Heritage Value/Interest (OHA Reg. 9/06)

- 1. Design/Physical Value: Possibly an early house; heavily modified.
- 2. Historical Value: None identified
- 3. Contextual Value: Contributes to early 20<sup>th</sup> century agricultural activity of study area.



## BARN

Date: mid-late 19<sup>th</sup> century Description: Timber frame, rectangular, medium pitch metal clad roof

- 1. Design/Physical Value: Once popular style of barn. Many still standing in the area.
- 2. Historical Value: None identified
- 3. Contextual Value: Contributes to early 20<sup>th</sup> century agricultural activity of study area.





Site #15 Location: 2284 Mullifarry Drive Lot: 11 Concession: 2, S.E.R.



Date: c. 1960's-1970's Description: Split level, hip roof Ranch style, brick siding

- 1. Design/Physical Value: Typical design of 1960s
- 2. Historical Value: None noted
- 3. Contextual Value: None noted





Site #16 Location: 2106 Mullifarry Drive Lot: 10 Concession: 2, S.E.R.



Date: c. 1920's Description: One and a half storey brick, gambrel roof

- 1. Design/Physical Value: Relatively uncommon style in the area.
- 2. Historical Value: None identified
- 3. Contextual Value: Contributes to early 20<sup>th</sup> century agricultural activity of study area.





Site #17 Location: 20727 Brown Road Lot: 10 Concession: 3, S.E.R.



#### Date: c. 1900 ? ; modern addition

Description: Possible one and a half storey, medium pitch gable end roof; frame house, modern one storey addition

- 1. Design/Physical Value: Heavily modified
- 2. Historical Value: None identified
- 3. Contextual Value: Contributes to early 20<sup>th</sup> century agricultural activity of study area.





Site #18 Location: 1880 Mullifarry Drive Lot: 7 Concession: 2, S.E.R.



Date: c. 1960s Description: One storey Ranch style, gable-roof, brick-siding

- 1. Design/Physical Value: Typical design of the 1960's
- 2. Historical Value: None noted
- 3. Contextual Value: None noted





Site #19 Location: 1840 Mullifarry Drive Lot: 8 Concession: 2, S.E.R.



Date: c. 1880's-1900 Description: Two storey brick; "L" plan; shallow pitch hipped roof porch on main façade

- 1. Design/Physical Value: Large house; good condition
- 2. Historical Value: None identified
- 3. Contextual Value: Contributes to early 20<sup>th</sup> century agricultural activity of study area





#### Site #20 Location: 28558 & 28560 Kerwood Road Lot: 12 Concession: 2, S.E.R.



Date: 1960's-1970's Description: One storey Ranch style, gable-roof, brick-siding

- 1. Design/Physical Value: Typical design of 1960s
- 2. Historical Value: None noted
- 3. Contextual Value: None noted





Site #21 Location: 1672 Mullifarry Drive Lot: 6 Concession: 2, S.E.R.



# HOUSE

Date: 1920's-1930's Description: red brick, one and a half storey, hipped gambrel roof with side dormer, porch on end wall

Heritage Value/Interest (OHA Reg. 9/06)

- 1. Design/Physical Value: Unusual roof design
- 2. Historical Value: None identified
- 3. Contextual Value: Contributes to early 20<sup>th</sup> century agricultural activity of study area



# BARN

Date:

Description: timber frame; medium pitch metal clad roof

- 4. Design/Physical Value: Once popular style of barn. Many still standing in the area
- 5. Historical Value: None identified
- 6. Contextual Value: Contributes to early 20<sup>th</sup> century agricultural activity of study area





Site #22 Location: 1522 Mullifarry Drive Lot: 5 Concession: 2, S.E.R.



Date: c. 1920's ? modern addition Description: One and a half storey house, steep pitch roof; modern two storey addition

- 1. Design/Physical Value: Heavily modified
- 2. Historical Value: None identified
- 3. Contextual Value: Contributes to early 20<sup>th</sup> century agricultural activity of study area





Site #23 Location: 1533 Mullifarry Drive Lot: 5 Concession: 3, S.E.R.



# HOUSE

Date: c. 1890-1900 Description: Two storey brick; low pitch hip gable roof, modern two storey porch

Heritage Value/Interest (OHA Reg. 9/06)

- 1. Design/Physical Value: Large house; good condition
- 2. Historical Value: None identified
- 3. Contextual Value: Contributes to early 20<sup>th</sup> century agricultural activity of study area



## BARN

Date: late 19<sup>th</sup> /early 20<sup>th</sup> century Description: Timber frame, medium pitch gable end roof; concrete silo

- 4. Design/Physical Value: Once popular style of barn. Many still standing in the area
- 5. Historical Value: None identified
- 6. Contextual Value: Contributes to early 20<sup>th</sup> century agricultural activity of study area





#### Site #24 Location: 1579 Mullifarry Drive Lot: 5 Concession: 3, S.E.R.



## Date: c.1900

Description: Timber frame, medium pitch gable end roof, concrete silos.

- 1. Design/Physical Value: Once popular style of barn. Many still standing in the area
- 2. Historical Value: None identified
- 3. Contextual Value: Contributes to early 20<sup>th</sup> century agricultural activity of study area





Site #25 Location: 28453 Kerwood Road Lot: 6 Concession: 3, S.E.R.



# HOUSE

Date: c. 1920-1930 Description: One and a half storey; modern vinyl siding; medium pitch roof

## Heritage Value/Interest (OHA Reg. 9/06)

- 1. Design/Physical Value: Heavily modified
- 2. Historical Value: None identified
- 3. Contextual Value: Contributes to early 20<sup>th</sup> century agricultural activity of study area



## BARN

Date: late 19<sup>th</sup> /early 20<sup>th</sup> century Description: Timber frame, medium pitch gable end roof

- 4. Design/Physical Value: Once popular style of barn. Many still standing in the area.
- 5. Historical Value: None identified
- 6. Contextual Value: Contributes to early 20<sup>th</sup> century agricultural activity of study area





Site #26 Location: 1933 Mullifarry Drive Lot: 8 Concession: 3, S.E.R.





Date: c. 1890-1910 Description: Two storey brick, steep pitch hip roof with Queen Anne style dormer on main façade; modern addition to ground floor main façade

- 1. Design/Physical Value: Large house; good condition
- 2. Historical Value: None identified
- 3. Contextual Value: Contributes to early 20<sup>th</sup> century agricultural activity of study area





Site #27 Location: 2017 Mullifarry Drive Lot: 9 Concession: 3, S.E.R.



Date: 1890s-1910 Description: Two and a half storey, brick, steeply pitched slate roof

- 1. Design/Physical Value: Large house
- 2. Historical Value: None identified
- 3. Contextual Value: Contributes to early 20<sup>th</sup> century agricultural activity of study area





Site #28 Location: 2173 Mullifarry Drive Lot: 10 Concession: 3, S.E.R.



# Date: c. 1870's-1880's

Description: Similar to Site #1; paired brackets modern roof; large modern addition at rear

- 1. Design/Physical Value: Large house, in good condition; brackets are prominent; exterior largely unaltered except for removal of porches.
- 2. Historical Value: Indicative that original owner had been prosperous
- 3. Contextual Value: All farm buildings new





Site #29 Lot: 11 Concession: 3, S.E.R.



**BARN** (right side of photo)

Date: 1960's-1970's Description: Similar gable roof, medium pitch

- 1. Design/Physical Value: Once popular style of barn. Many still standing in the area
- 2. Historical Value: None identified
- 3. Contextual Value: Contribute to early 20<sup>th</sup> century agriculture activity of study area





Site #30 Location: 2754 Mullifarry Drive Lot: 15 Concession: 2, S.E.R.



# HOUSE

Date: c. 1860-1880's Description: One and a half storey brick, "L" plan; medium pitch roof, gable end, porch on main

Heritage Value/Interest (OHA Reg. 9/06)

- 1. Design/Physical Value: Early use of red brick
- 2. Historical Value: None identified
- 3. Contextual Value: Contributes to early 20<sup>th</sup> century agricultural activity of study area



## BARN

Date: early 20<sup>th</sup> century Description: Small, two storey timber barn with multiple windows; possibly former poultry/pig barn

- 1. Design/Physical Value: Once popular style of barn. Many still standing in the area
- 2. Historical Value: Example of non-cattle barn noted in study area
- 3. Contextual Value: Contributes to early 20<sup>th</sup> century agricultural activity of study area





Site #31 Location: 28409 Brown Road Lot: 9 Concession: 3, S.E.R.



# HOUSE

Date: c. 1870's-1880's Description: Similar to Site #1; paired brackets modern roof; new porch

Heritage Value/Interest (OHA Reg. 9/06)

- 1. Design/Physical Value: Large house; good condition; brackets are prominent; exterior largely unaltered except for removal of porches
- 2. Historical Value: Indicative that original owner had been prosperous
- 3. Contextual Value: Contributes to early 20<sup>th</sup> century agricultural activity of study area



## BARN

Date: late 19<sup>th</sup> /early 20<sup>th</sup> century Description: Gambrel roof, frame barn with smaller gable roof barn

- 1. Design/Physical Value: Once popular style of barn. Many still standing in the area
- 2. Historical Value: None identified
- 3. Contextual Value: Contributes to early 20<sup>th</sup> century agricultural activity of study area





Site #32 Location: 2245 Cuddy Road Lot: 11 Concession: 2, N.E.R.



Date: late 19<sup>th</sup> century Description: One and a half storey "L" plan; medium pitch roof; too far from road to evaluate

- 1. Design/Physical Value: Unknown
- 2. Historical Value: None identified
- 3. Contextual Value: Contributes to early 20<sup>th</sup> century agricultural activity of study area





Site 33 Location: 2068 Mullifarry Drive Lot: 9 Concession: 2, S.E.R.



Date: c. 1890-1910 Description: Two storey brick, steep pitch hip roof; gable end on front projection

- 1. Design/Physical Value: Large house; good condition
- 2. Historical Value: None identified
- 3. Contextual Value: Contributes to early 20<sup>th</sup> century agricultural activity of study area





Site #34 Location: 1566 Mullifarry Drive Lot: 5 Concession: 2, S.E.R.



## Date: c. 1900

Description: Possible one and a half storey, medium pitch gable end roof; frame house, modern one storey addition

- 1. Design/Physical Value: Heavily modified
- 2. Historical Value: None identified
- 3. Contextual Value: Contributes to early 20<sup>th</sup> century agricultural activity of study area





Site #35 Location: 2100 Mullifarry Drive Lot: 10 Concession: 2, S.E.R.



Date: late 19<sup>th</sup> century Description: Brick one and a half storey

- Heritage Value/Interest (OHA Reg. 9/06) 1. Design/Physical Value: Not identified from road
  - 2. Historical Value: None identified
  - 3. Contextual Value: Contributes to early 20<sup>th</sup> century agricultural activity of study area

n:\active\archaeology group\archaeology - temporary project folders\wind farm folders\tci - adelaide\adelaide heritage resource assessment - revised version\report\figures, appendix a and

appendix b for submission to ministry\nightmare - appendix a.docx

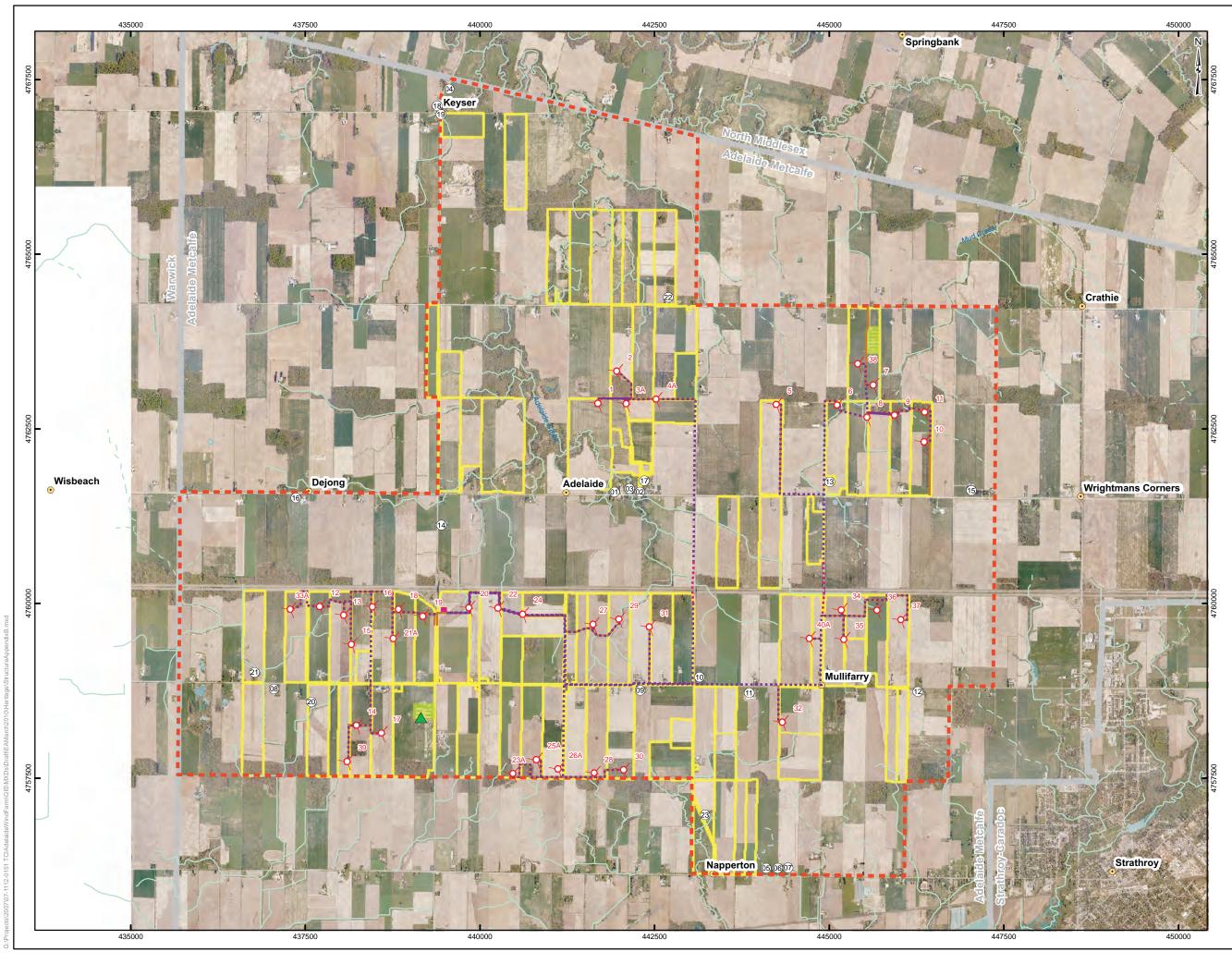




# **APPENDIX B**

Representative Cultural Structures located within the Study Area or on Participating Parcels that Do Not have Proposed Turbine Related Activities





# LEGEND


Y Turbine

- Structure Location, Appendix B
- A Permanent MET Mast
- ····· Overhead Cable
- ····· Underground Cable
- Access Road
- Substation
- Site Study Area
- Watercourse, Permanent
- Watercourse, Intermittent
- Proposed Laydown / Staging Area
- Optioned Lots
- Municipal Boundary
- Waterbody, Permanent
- Wetland, Permanent



# REFERENCE


Base Data - MNR NRVIS, obtained 2004, CANMAP v2006.4 Produced by Golder Associates Ltd under licence from Ontario Ministry of Natural Resources, © Queens Printer 2010 Air Photo - Spring 2006 First Base Solutions. Datum: NAD 83 Projection: UTM Zone 17N




























Site # 5 House and out buildings located at 2594 Napperton Drive





## Site # 6 House located at 2658 Napperton Drive



Site # 7 House and out buildings located at 2658 Napperton Drive





Site # 8 House and out buildings located at 1333 Mullifarry Drive







Site # 10 House and out buildings located at 2454 Mullifarry Drive



Site # 11 House and out buildings located at 2608 Mullifarry Drive

